

Google Maps Gainesville, FL to 5844-5850 SW 102nd Ct, Drive 50.3 miles, 1 h 2 min Cedar Key, FL 32625

Gainesville, FL

Q

Take S Main St and SW Williston Rd to FL-24 W

15 min (7.9 mi)

- Head south on S Main St toward SW 1 Ave/SW 1st Ave
 - At the traffic circle, take the 3rd exit and stay on S Main St

— 1.9 mi

▶ 3. Turn right onto SW Williston Rd

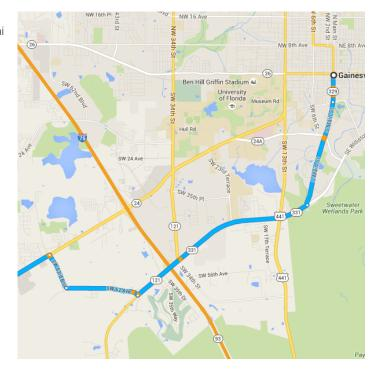
- 3.5 mi

Turn right onto SW 62 Ave/SW 62 Nd Ave
Continue to follow SW 62 Nd Ave

5. Slight right onto SW 63rd Blvd

7

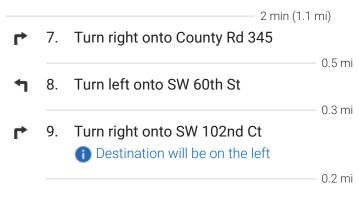
— 0.7 mi

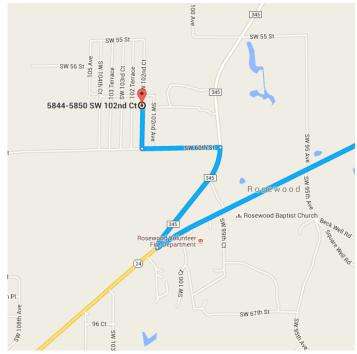


6. Use any lane to turn left onto FL-24 W

— 47 min (41.4 mi)

Continue on County Rd 345. Drive to SW 102nd Ct





5844-5850 SW 102nd Ct

Cedar Key, FL 32625

projects, traffic, weather, or other events may cause conditions to differ from the map results, and you should plan your route accordingly. You must obey all signs or notices regarding your route.

