

Tampa, FL

Get on I-275 S from N Florida Ave

1. Head west on E Zack St toward N Marion
St

322 ft

2. Turn right onto N Florida Ave

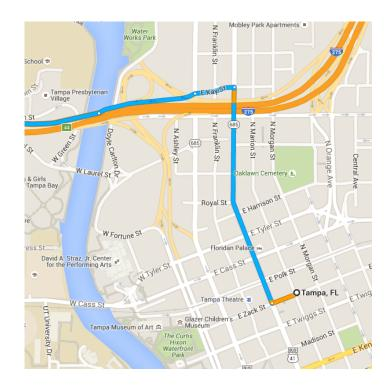
0.5 mi

3. Turn left onto E Kay St

479 ft

4. Use the right 2 lanes to take the ramp onto I-275 S

0.2 mi



Take FL-589 Toll N to FL-52 W in Pasco County. Take exit 27 from FL-589 Toll N

32 min (33.1 mi)

↑ 5. Merge onto I-275 S

4.0 mi

6. Use the right 2 lanes

 Use the right 2 lanes to take exit 39 to merge onto FL-589 Toll N/FL-60 W toward Tampa Airport/Clearwater

1 Continue to follow FL-589 Toll N

A Partial toll road

Δ

Parts of this road are closed 9:00 PM - 6:00 AM

— 6.5 mi

7. Keep left to stay on FL-589 Toll N

▲ Toll road

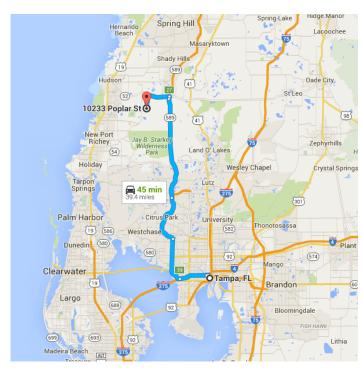
A

Parts of this road may be closed at certain times or days

7.6 mi

8. Keep left at the fork to stay on FL-589 Toll

▲ Toll road





Take exit 27 for FL-52 toward San Antonio/Dade City



0.3 mi

Continue on FL-52 W. Take Lake Dr to Catalona Ave

10 min (5.4 mi)

10. Use the left 2 lanes to turn left onto FL-52 W

A Partial toll road

3.1 mi

11. Turn left onto Key Lime Dr

12. Turn left onto Oconee Blvd

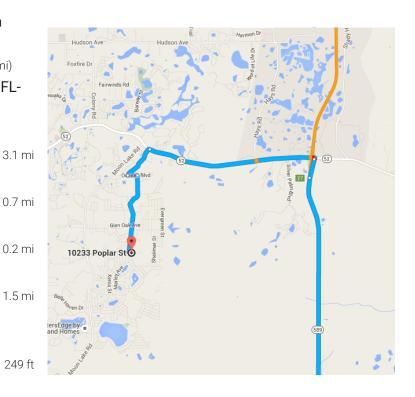
0.2 mi

13. Turn right onto Lake Dr

Turn left onto Catalona Ave 14.

Destination will be on the left

249 ft



10233 Poplar St

