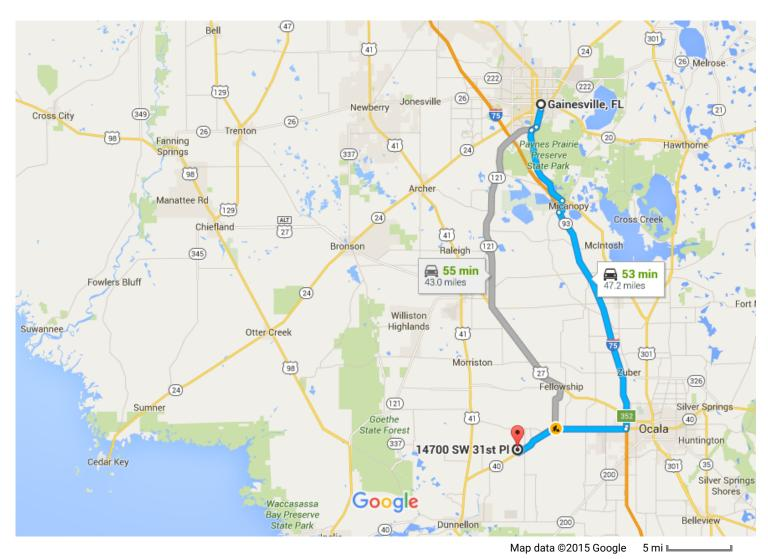
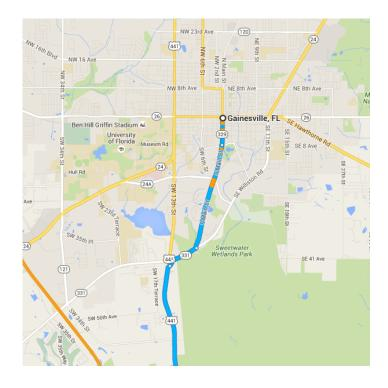
Google Maps Gainesville, FL to 14700 SW 31st Pl, Ocala, FL Drive 47.2 miles, 53 min 34481



Gainesville, FL

Take S Main St to US-441 S

6 min (3.0 mi) t Head south on S Main St toward SW 1 1. Ave/SW 1st Ave 0.5 mi Ģ At the traffic circle, take the 3rd exit and 2. stay on S Main St 1.9 mi 3. Turn right onto FL-331 S/SW Williston Rd 0.5 mi Turn left toward US-441 S 4. 0.1 mi

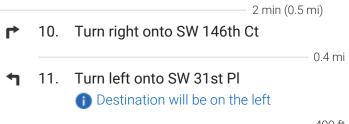


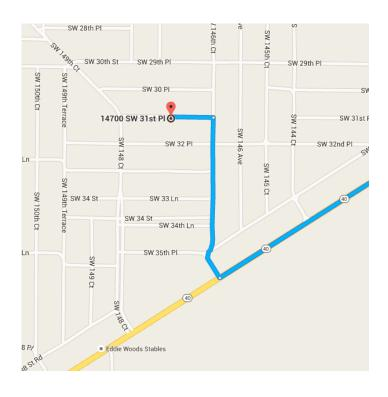
Follow US-441 S, I-75 S and FL-40 W to SW 146th Ct in Marion County

		45 min (43.	45 min (43.7 mi)	
٦	5.	Slight left onto US-441 S		
L,	6.	Turn right onto Co Rd 234	— 8.0 mi	
\$	7.	Turn left to merge onto I-75 S	— 1.4 mi	
۲	8.	Take exit 352 for FL-40 toward Ocala/Sliver Springs	- 22.6 mi	
Ļ	9.	0.2 mi Furn right onto FL-40 W/W Silver Springs Blvd Continue to follow FL-40 W		
			- 11.5 mi	

41 Grandin (24 26 Melros 26 Jonesville **O**Gainesville, FL Newberry 21 Interlache Edgar 24) 121 Orange Springs тору 24 Cross Creek (41) Raleigh (12) Bronson McIntosh **53 min** 47.2 miles (27) Williston Citra (441) Fort McCoy Williston Highlands 41 301 Morriston 27) Fellowship ber (326) (464) Silver Springs Goethe State Forest 3 (41) (40) Ocala 337-14700 SW 31st PIO Huntingtor 40 (301) (35) 200 Silver Springs Shores 200 Bellev (40) Dunnellon Ocklawaha

Continue on SW 146th Ct. Drive to SW 31st Pl





14700 SW 31st PI

Ocala, FL 34481

