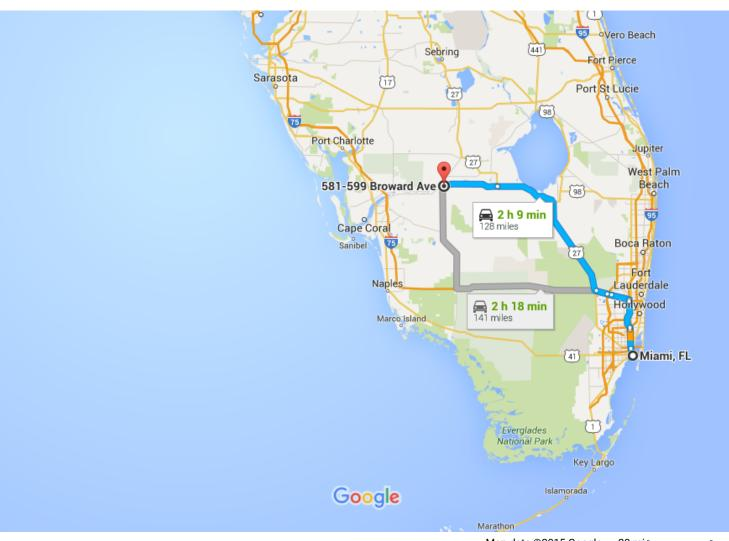
Google Maps Miami, FL to 581-599 Broward Ave, LaBelle, Drive 128 miles, 2 h 9 min FL 33935



Map data ©2015 Google 20 mi

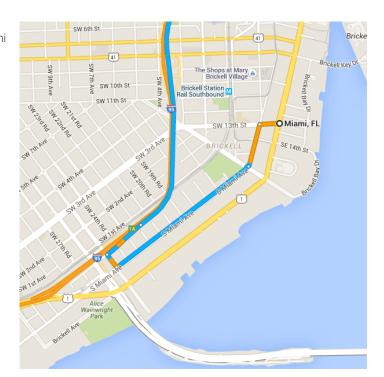
Miami, FL

Get on I-95 N from S Miami Ave

5 min (1.3 mi) t 1. Head west on SE 13th St toward Brickell Ave 482 ft Turn left at the 1st cross street onto S 2. ← Miami Ave 0.2 mi Q 3. At the traffic circle, take the 2nd exit and stay on S Miami Ave 0.8 mi Turn right onto SW 25th Rd 4. 384 ft

5. Turn right to merge onto I-95 N

- 0.2 mi

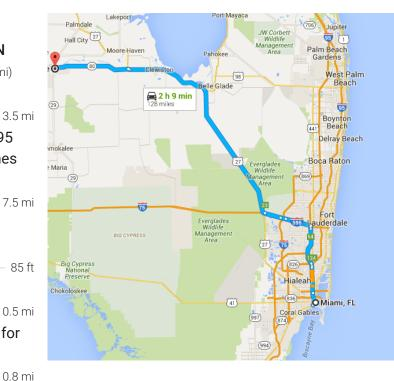


Take I-95 Express, FL-91/Florida's Turnpike, I-595 W and US-27 N/US Hwy 27 N to FL-80 in Hendry County. Exit from US-27 N/US Hwy 27 N

1 h 40 min (104 mi)

- 8. Merge onto I-95 N
- Keep left at the fork to continue on I-95 Express, follow signs for Express Lanes
 Toll road
- 8. Take the exit toward Florida Turnpike/Florida 826
- 9. Merge onto I-95 N
- 10. Use the left 2 lanes to take exit 12A for Florida 826 W/Florida's Turnpike
- 11. Keep left at the fork, follow signs for Turnpike and merge onto FL-91/Florida's Turnpike



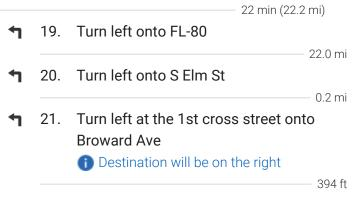


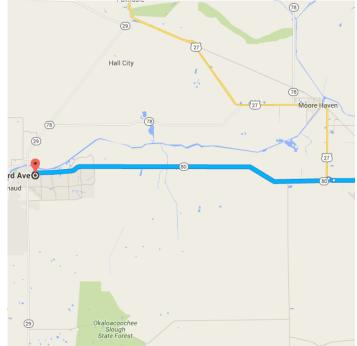
– 11.0 mi

8

۲	12.	Use the right 2 lanes to take exit 54 FL-84/I-595/US-441 toward Ft Lauderdale A Toll road	for 0.5 mi
Ŷ	13.	Keep left at the fork, follow signs fo 595 W A Partial toll road	r I-
4	14.	Keep left and merge onto FL-84 W/I W Continue to follow I-595 W Partial toll road	
4	15.	Keep left to stay on I-595 W	7.6 mi 1.5 mi
*	16.	Merge onto I-75 N	4.8 mi
٢	17.	Take exit 23 to merge onto US-27 N/US Hwy 27 N toward S Bay	
۲	18.	Take the exit toward FL-80	55.8 mi
			0.4 mi

Follow FL-80 to Broward Ave in LaBelle





These directions are for planning purposes only. You may find that construction projects, traffic, weather, or other events may cause conditions to differ from the map results, and you should plan your route accordingly. You must obey all signs or notices regarding your route.

Live traffic	Fast Slow

