

Imagery ©2015 Landsat, Data SIO, NOAA, U.S. Navy, NGA, GEBCO, Map data ©2015 Google

Klamath Falls, OR

1

Get on US-97 S from Main St

3 min (0.9 mi)

Head northwest on S 7th St toward US-97 **BUS N**

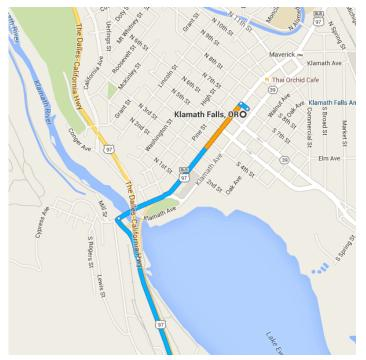
164 ft

Turn left at the 1st cross street onto US-97 BUS S/Main St

(1) Continue to follow Main St

* Turn left to merge onto US-97 S toward HI-140/OR-66/Medford/Ashiand Weed

0.2 mi



Merge onto US-97 S

Entering California

Continue on 99-97 Cutoff to Montague

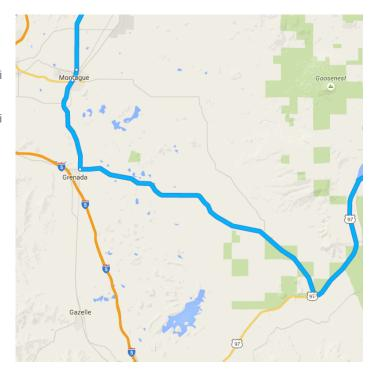
25 min (23.6 mi)

5. Turn right onto 99-97 Cutoff

17.7 mi

6. Turn right onto Montague Grenada Rd

5.8 mi



↑ Continue onto S 11th St

27 s (0.2 mi)

Take Ager Rd and Ager Beswick Rd to Ridge View Dr

38 min (19.9 mi)

8. Continue straight onto N 11th St

0.5 mi

Continue onto Ager Rd/Montague Ager Rd

Continue to follow Ager Rd
10.0 mi

10. Turn right onto Ager Beswick Rd

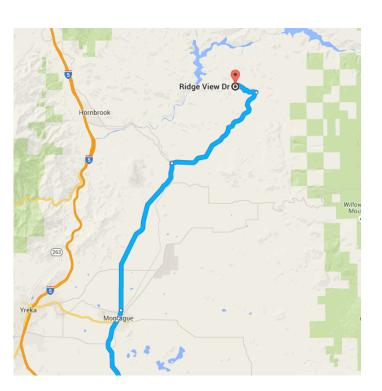
7.8 mi

11. Sharp left onto Crest Ln

12. Turn left onto Ridge View Dr

1 Destination will be on the right

0.2 mi



Ridge View Dr

Montague, CA 96064

