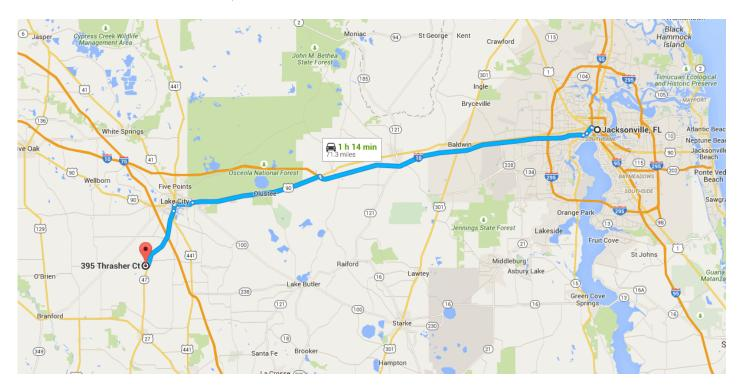


Directions from Jacksonville, FL to 395 Thrasher Ct



o Jacksonville, FL

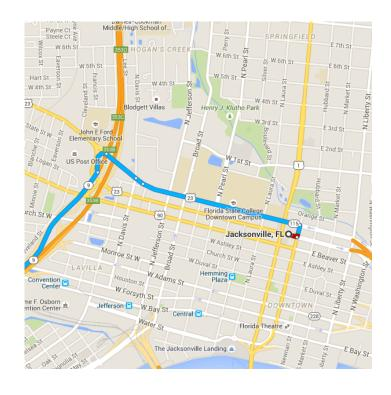
Get on FL-228 W/I-95 S/US-17 S from E State St

1.1 mi / 3 mir

0.1 mi

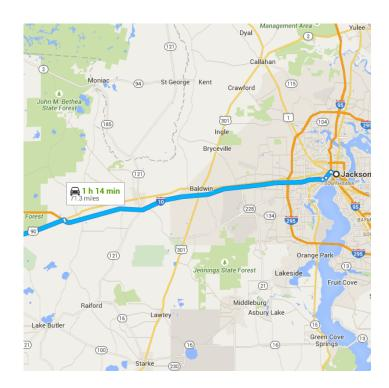
		1.1 mi	/ 3 min
†	1.	St	
4	2.	Turn left at the 1st cross street onto Ocean St	
4	3.	Turn left at the 1st cross street onto State St	
†	4.	Continue onto Old Kings Rd	0.7 mi 217 ft
1	5.	Continue onto Kings Rd	0.2 mi
*	6.	Slight left to merge onto FL-228 W/I-	95

S/US-17 S toward I-10



Follow I-10 W to FL-10 W/US-90 W in Baker County. Take exit 324 from I-10 W

		39.3 n	ni / 34 min
*	7.	Merge onto FL-228 W/I-95 S/US-1	7 S — 1.0 mi
1	8.	Keep right at the fork to continue of	
			0.7 mi
Î	9.	Continue onto I-10 W	_ 37.4 mi
r	10.	Take exit 324 for US-90 toward Sanderson/Olustee	27.11111
			0.2 mi



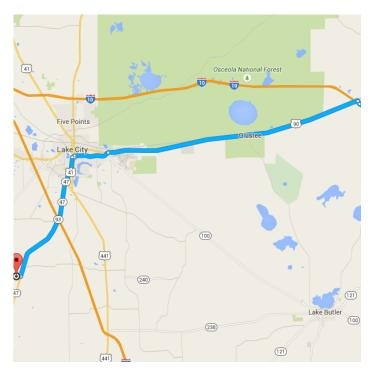
Continue on FL-10 W/US-90 W. Take FL-47 S to Thrasher Ct in Columbia County

30.9 mi / 39 min

0.3 mi

4	11.	Turn left onto FL-10 W/US-90 W (s for Olustee/Lake City)	igns 18.2 mi
ኻ	12.	Slight left onto SE Baya Dr	- 2.5 mi
4	13.	Turn left onto S Marion Ave	= 0.1 mi
₽	14.	Turn right onto W Montgomery St	- 0.1 mi
4	15.	Turn left at the 2nd cross street on Main Blvd	to SW
7	16.	Slight right onto FL-47 S	= 0.8 mi = 8.8 mi
r	17.	Turn right onto Thrasher Ct	- 0.01111

Destination will be on the right



o 395 Thrasher Ct

Lake City, FL 32024

results, and you should plan your route accordingly. You must obey all signs or notices regarding your route.

 $Imagery @2015 \ Data \ SIO, \ NOAA, \ U.S. \ Navy, \ NGA, \ GEBCO, \ Landsat, \ Map \ data \ @2015 \ Google$

