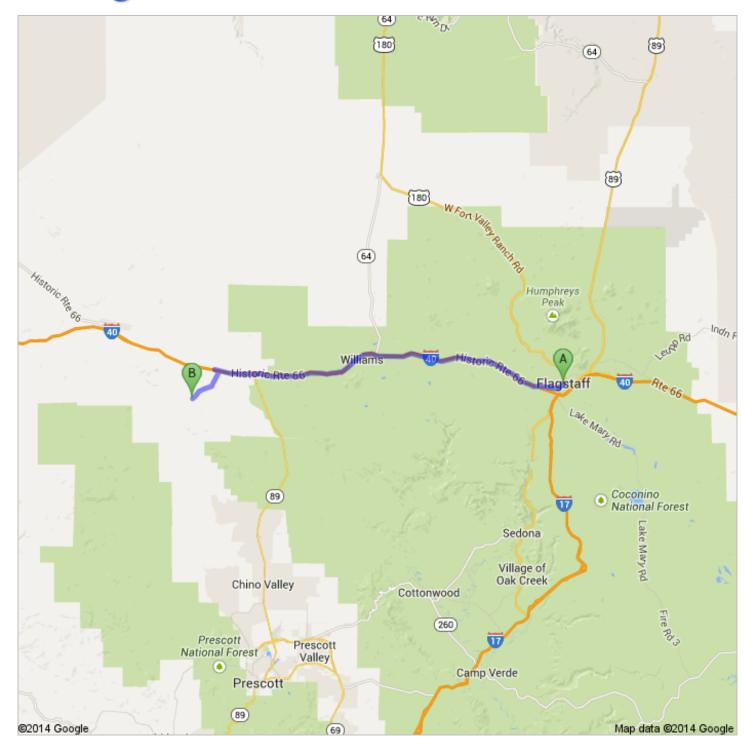
## Directions to Prairie Dog Rd 63.7 mi – about 1 hour 17 mins







 Head west on Historic Rte 66 toward N Humphreys St About 2 mins go 0.6 mi total 0.6 mi



 Turn right onto I-40BUS W/Historic Rte 66 (signs for US-66 W/Los Angeles/Interstate 40 W/Interstate 40 Business)

About 6 mins



Flagstaff Amtrak

> go 4.0 mi total 4.6 mi



Merge onto I-40 W via the ramp to Los Angeles About 42 mins

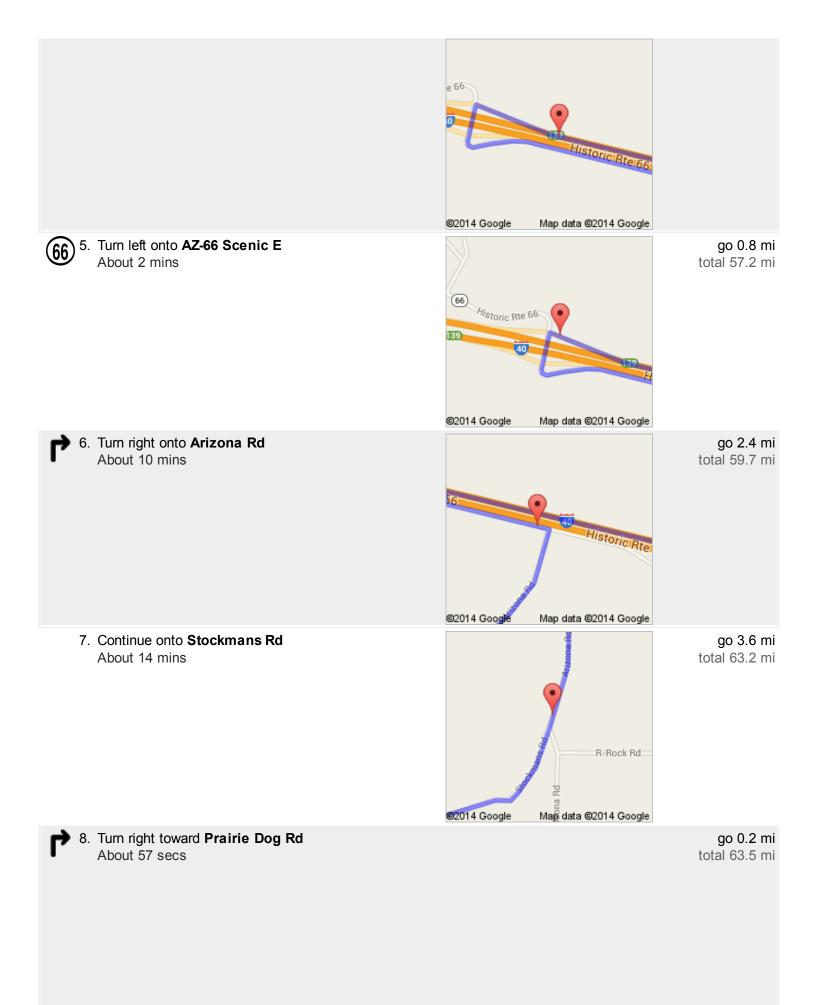


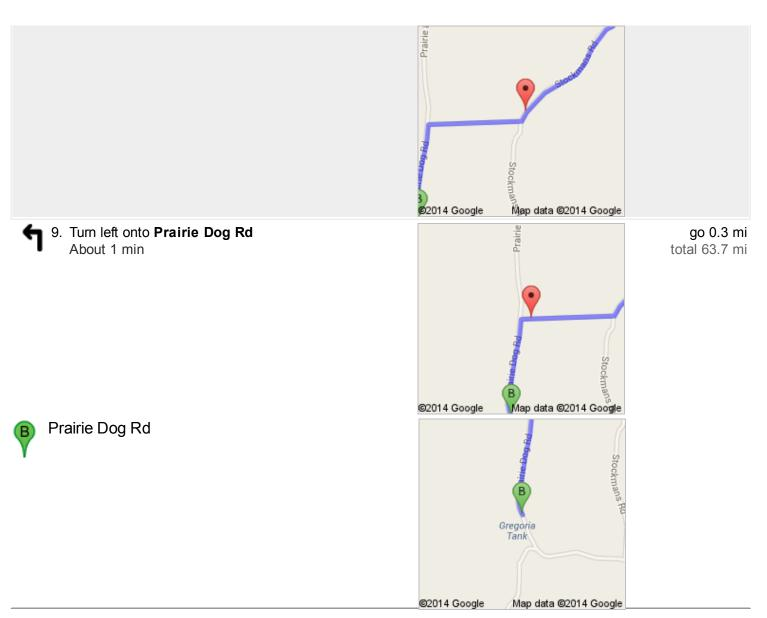
go 51.6 mi total 56.2 mi



4. Take exit 139 toward Crookton Rd

go 0.2 mi total 56.4 mi





These directions are for planning purposes only. You may find that construction projects, traffic, we ather, or other events may cause conditions to differ from the map results, and you should plan your route accordingly. You must obey all signs or notices regarding your route. Map data ©2014 Google

Directions weren't right? Please find your route on maps.google.com and click "Report a problem" at the bottom left.





## 2132.kmz

Public · 27 views

Created on May 6  $\cdot$  By Bryson  $\cdot$  Updated 4 minutes ago

Polygon Measure



From: Flagstaff, AZ



Driving directions to Unknown road Starting from Historic Rte 66

- 1 Head west on Historic Rte 66 toward N Humphreys St
- 2 Turn right onto I-40BUS W/Historic Rte 66 (signs for US-66 W/Los Angeles/Interstate 40 W/Interstate 40 Business)
- 3 Merge onto I-40 W via the ramp to Los Angeles

4 Take exit 139 toward Crookton Rd

- 5 Turn left onto AZ-66 Scenic E
- 6 Turn right onto Arizona Rd
- 7 Slight right onto Antelope Run Rd
- 8 Antelope Run Rd turns left and becomes Prairie Dog Rd
- 9 Turn right onto Raging Crab Rd
- 10 Take the 1st left onto Looking Glass Rd
- 11 Turn right

Arriving at Unknown road

Total: 65.1 mi - about 1 hour 24 mins

The yellow line represents continued directions from the Google Maps ending point to the outline of your property a distance of 0.52 of a mile.

At the end of the Google directions turn directly South and continue off road 0.52 of a mile. NE corner of property.



To: Unknown road



**Continued Directions** 

The yellow line represents continued directions from the Google Maps ending point to the outline of your property a distance of 1.40miles

Continue West on dirt road at end point for 0.81 miles. Then turn North for 0.07miles. Turn west and follow dirt road for 0.25 miles.

Continue North on dirt road for about 0.54 miles. The property will be located just north of this point.