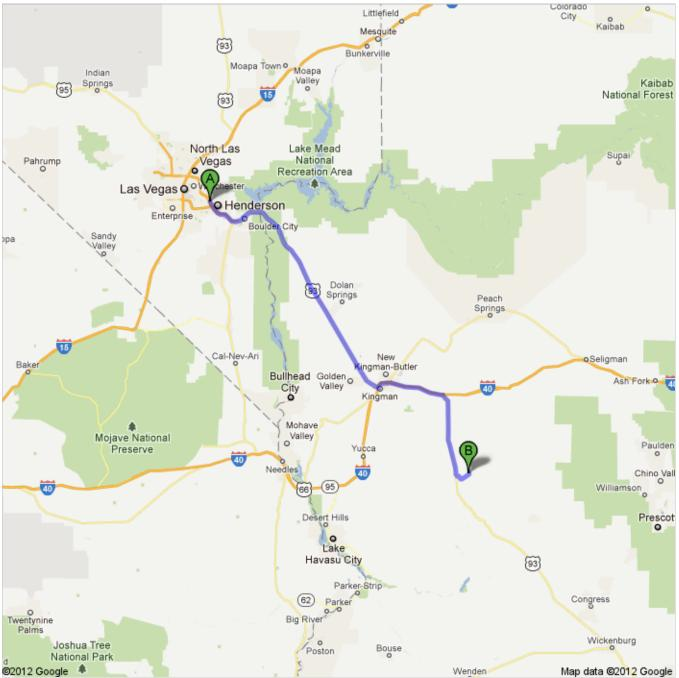


Directions to Unknown road 147 mi – about 2 hours 50 mins

4369



1 of 2 4/22/2012 7:54 PM



I-515 S

515	1.	Head southeast on I-515 S/US-93 S/US-95 S About 8 mins	go 7.8 m total 7.8 m
93	2.	Continue onto US-93 S/US-95 S Continue to follow US-93 S About 7 mins	go 5.8 m total 13.6 m
93	3.	Turn left onto US-93 S/Great Basin Hwy About 7 mins	go 4.0 m total 17.6 m
93	4.	Slight left to stay on US-93 S/Great Basin Hwy About 1 min	go 0.5 m total 18.1 m
93	5.	Keep right at the fork About 1 min	go 220 fi total 18.2 m
93	6.	Slight left to stay on US-93 S/Great Basin Hwy Continue to follow US-93 S Entering Arizona About 1 hour 16 mins	go 72.6 m total 90.7 m
40	7.	Turn left to merge onto I-40 E/US-93 S toward US-93 S/Flagstaff/Phoenix About 21 mins	go 22.4 m total 113 m
7	8.	Take exit 71 for US-93 S toward Wickenburg/Phoenix	go 0.4 m total 114 m
93	9.	Slight right onto US-93 S About 27 mins	go 27.2 m total 141 m
ኅ	10.	Turn left toward Co Hwy 159/Old Rd About 4 mins	go 0.9 m total 142 m
Ļ	11.	Turn right onto Co Hwy 159/Old Rd Continue to follow Co Hwy 159 About 2 mins	go 0.6 m total 142 m
	12.	Continue onto Lower Trout Rd About 2 mins	go 0.8 m total 143 m
5	13.	Slight left at Lower Trout Creek Rd About 13 mins	go 3.3 m total 146 m
5	14.	Slight left	go 449 f total 147 m
B	Jnkı	nown road	

These directions are for planning purposes only. You may find that construction projects, traffic, weather, or other events may cause conditions to differ from the map results, and you should plan your route accordingly. You must obey all signs or notices regarding your route.

Map data ©2012 Google

Directions weren't right? Please find your route on maps.google.com and click "Report a problem" at the bottom left.

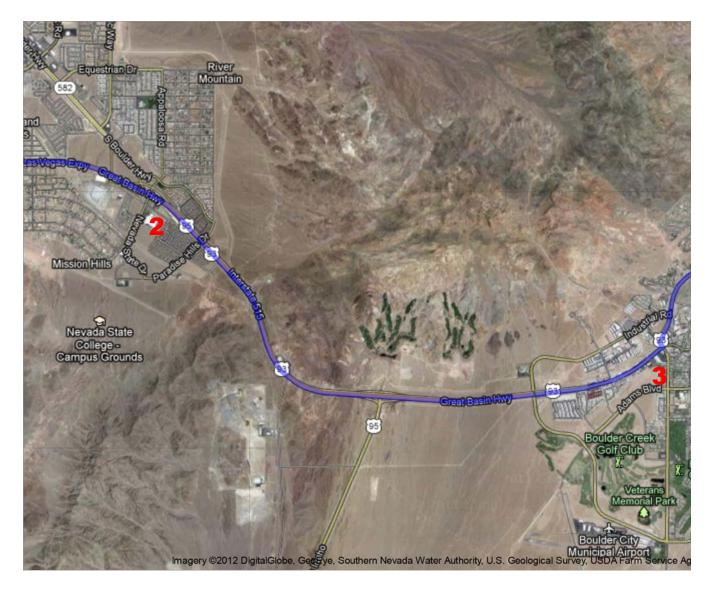
2 of 2





1 of 2 4/22/2012 7:54 PM





1 of 2 4/22/2012 7:56 PM






1 of 2 4/22/2012 7:58 PM





1 of 2 4/22/2012 8:00 PM





1 of 2 4/22/2012 8:01 PM





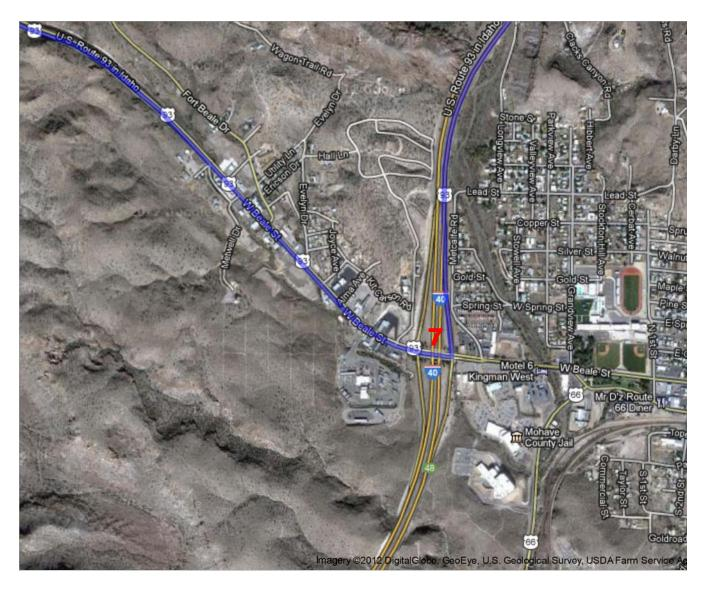
1 of 2 4/22/2012 8:03 PM





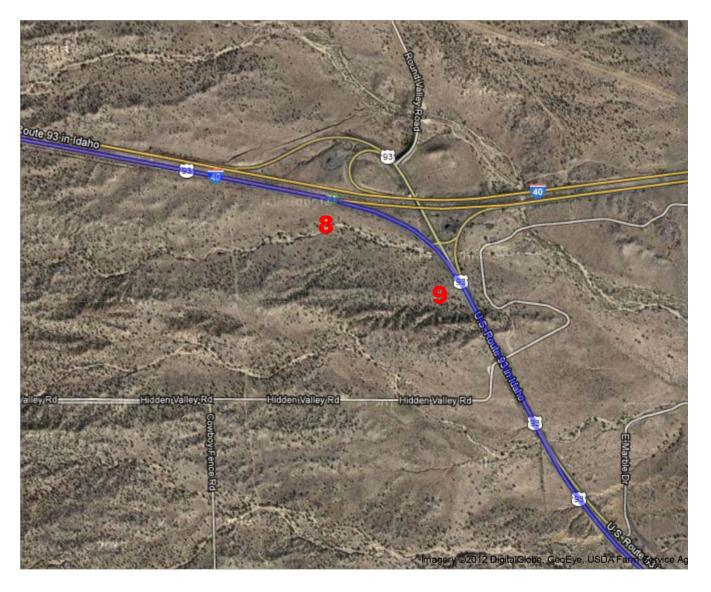
1 of 2 4/22/2012 8:05 PM





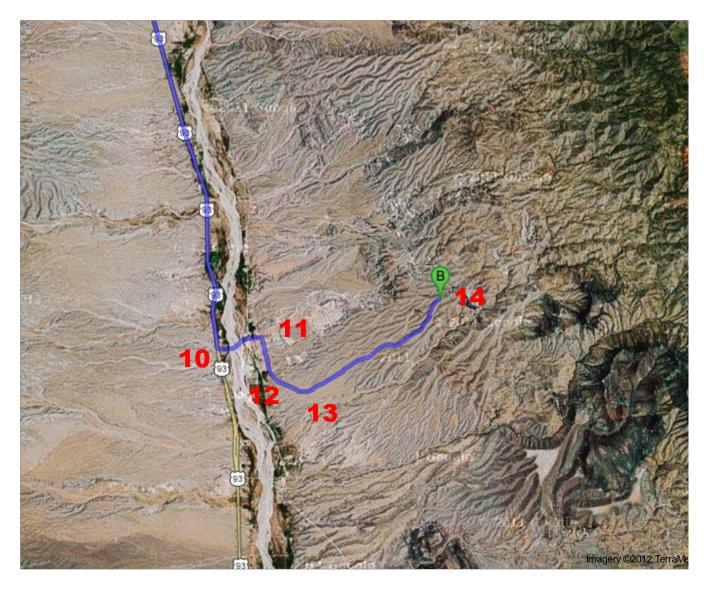
1 of 2 4/22/2012 8:06 PM





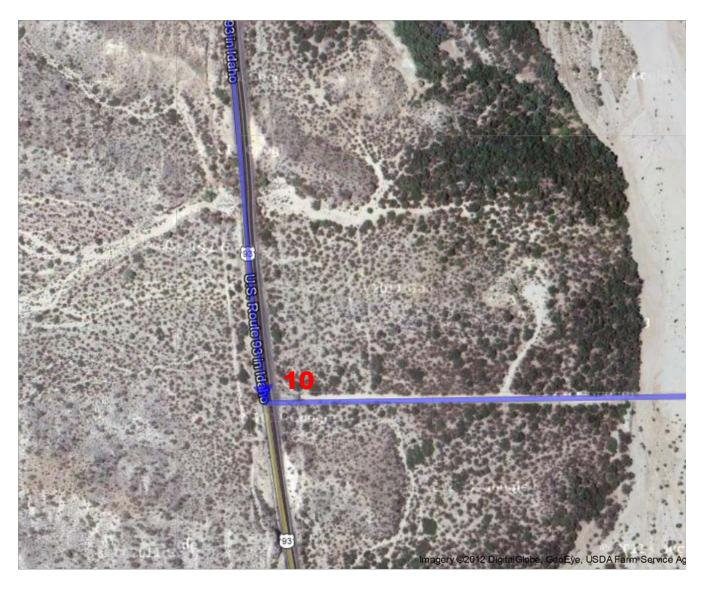
1 of 2 4/22/2012 8:07 PM





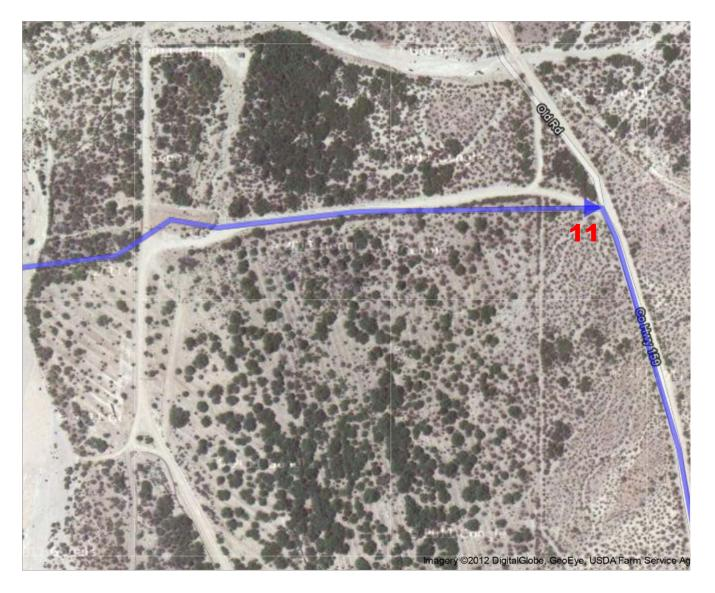
1 of 2 4/22/2012 8:08 PM





1 of 2 4/22/2012 8:11 PM





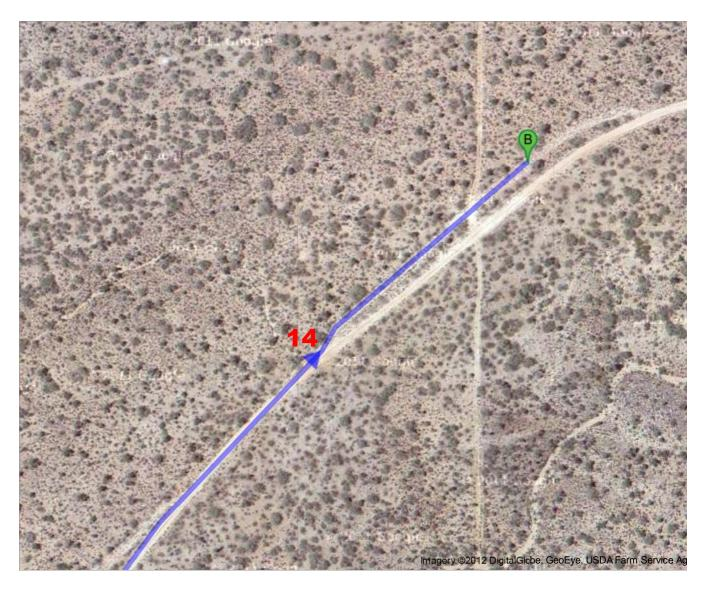
1 of 2 4/22/2012 8:13 PM





1 of 2 4/22/2012 8:16 PM



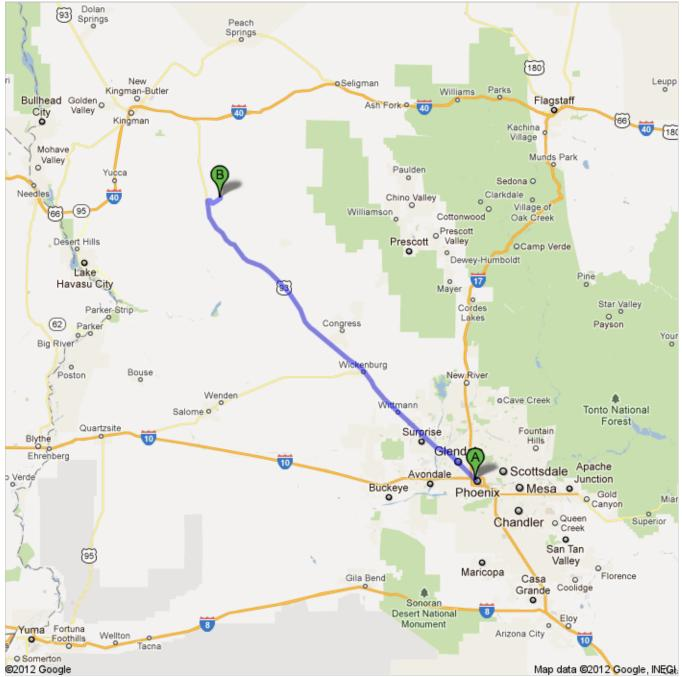


1 of 2 4/22/2012 7:48 PM



Directions to Unknown road 137 mi – about 2 hours 56 mins

4369



1 of 2 4/22/2012 7:49 PM



Grand Ave

. Head northwest on Grand Ave toward N 13th Ave About 1 hour 9 mins	go 48.5 mi total 48.5 mi
. Continue onto US-60 W/E Center/E Wickenburg Way About 6 mins	go 3.6 mi total 52.1 mi
. Turn right onto US-93 About 2 mins	go 1.3 mi total 53.4 mi
. At the traffic circle, continue straight onto US-93 N About 1 hour 18 mins	go 78.3 mi total 132 mi
. Turn right toward Co Hwy 159/Old Rd About 4 mins	go 0.9 mi total 133 mi
. Turn right onto Co Hwy 159/Old Rd Continue to follow Co Hwy 159 About 2 mins	go 0.6 mi total 133 mi
. Continue onto Lower Trout Rd About 2 mins	go 0.8 mi total 134 mi
. Slight left at Lower Trout Creek Rd About 13 mins	go 3.3 mi total 137 mi
. Slight left	go 449 ft total 137 mi
nknown road	
	. Continue onto US-60 W/E Center/E Wickenburg Way About 6 mins . Turn right onto US-93 About 2 mins . At the traffic circle, continue straight onto US-93 N About 1 hour 18 mins . Turn right toward Co Hwy 159/Old Rd About 4 mins . Turn right onto Co Hwy 159/Old Rd Continue to follow Co Hwy 159 About 2 mins . Continue onto Lower Trout Rd About 2 mins . Slight left at Lower Trout Creek Rd About 13 mins

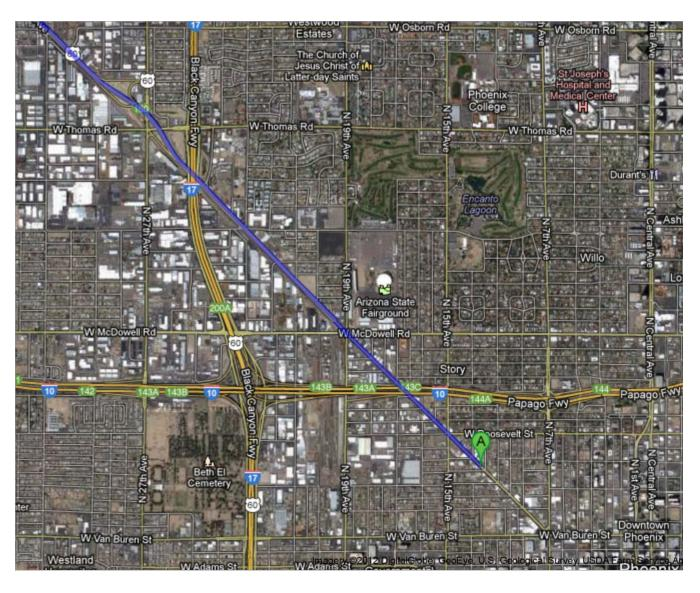
These directions are for planning purposes only. You may find that construction projects, traffic, weather, or other events may cause conditions to differ from the map results, and you should plan your route accordingly. You must obey all signs or notices regarding your route.

Map data ©2012 Google

Directions weren't right? Please find your route on maps.google.com and click "Report a problem" at the bottom left.

2 of 2






1 of 2 4/22/2012 7:38 PM





1 of 2 4/22/2012 7:39 PM





1 of 2 4/22/2012 7:41 PM





1 of 2 4/22/2012 7:42 PM





1 of 2 4/22/2012 7:43 PM





1 of 2 4/22/2012 7:44 PM





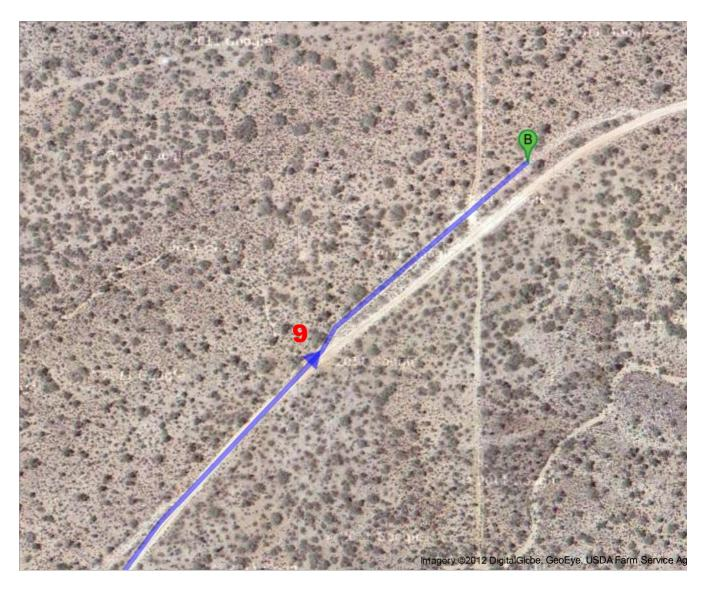
1 of 2 4/22/2012 7:45 PM





1 of 2 4/22/2012 7:46 PM





1 of 2 4/22/2012 7:48 PM