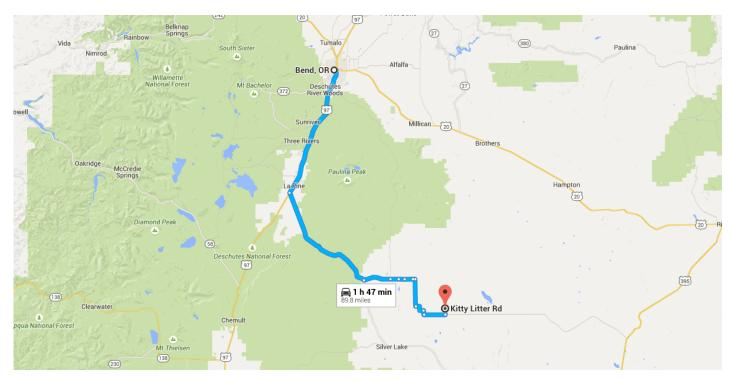
Google

Directions from Bend, OR to Kitty Litter Rd

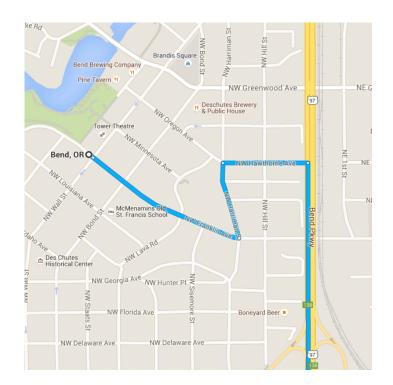


o Bend, OR

Take NW Franklin Ave and NW Hawthorne Ave to US-97 S/Bend Pkwy

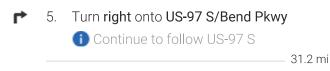
_____ 0.6 mi / 3 min

1. Head southeast toward NW Wall St
56 ft
2. Continue onto NW Franklin Ave
0.3 mi
3. Turn left onto NW Harriman St
0.1 mi
4. Turn right onto NW Hawthorne Ave
0.2 mi

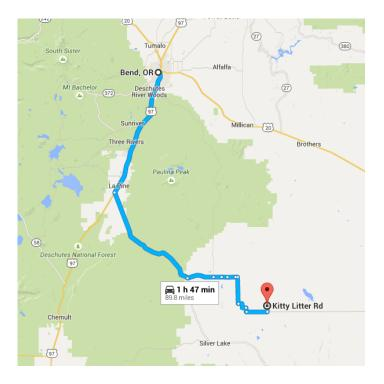


Continue on **US-97 S**. Take **OR-31 S** to **Kitty Litter Rd** in Lake County

87.7 mi / 1 h 40 min



1	6.	Turn left onto OR-31 S	29.2 mi
4	7.	Turn left onto County Rd 5-10	- 6.4 mi
t	8.	Continue onto Fort Rock Rd	- 1.9 mi
t	9.	Continue onto Co Rd 5-10	- 1.4 mi
1	10.	Continue onto Fort Rock Rd	
1	11.	Continue onto Co Rd 5-10	- 1.9 mi
L	12.	Turn right to stay on Co Rd 5-10	– 0.4 mi – 6.4 mi
*	13.	Merge onto Fort Rock Rd	- 2.8 mi
r ≁	14.	Turn right to stay on Fort Rock Rd	- 1.0 mi
4	15.	Turn left onto Christmas Valley Wagontire Rd	
		Turn left onto Kitty Litter Rd	– 5.0 mi



)

1

1.5 mi / 4 min





projects, traffic, weather, or other events may cause conditions to differ from the map results, and you should plan your route accordingly. You must obey all signs or notices regarding your route.

Imagery ©2015 Landsat, Map data ©2015 Google



Continued Directions

At the end of the Google Earth directions turn right onto the dirt road and continue for 0.75 of a mile. NW corner of property on right.