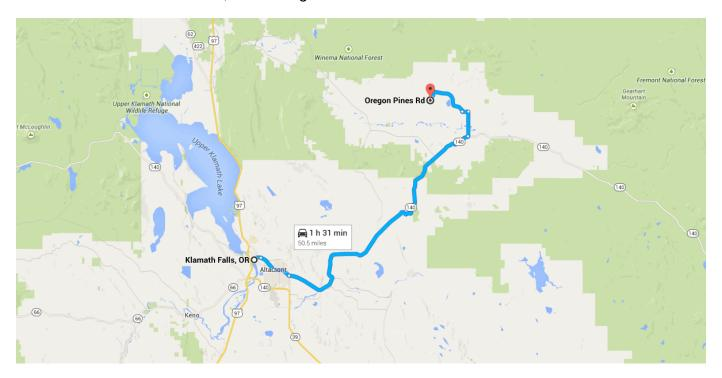
Klamath Falls, OR to Oregon Pines Rd, Sprague River, OR 97639 - Goog... https://www.google.com/maps/dir/Klamath+Falls,+OR/42.5055112,-121...

Google

### Drive 50.5 miles, 1 h 30 min

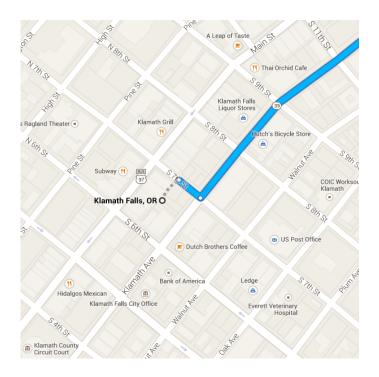
### Directions from Klamath Falls, OR to Oregon Pines Rd



## Klamath Falls, OR

Head southeast on S 7th St toward OR-39 BUS N

144 ft / 7 s



Take OR-140 E to Godow Spring Rd

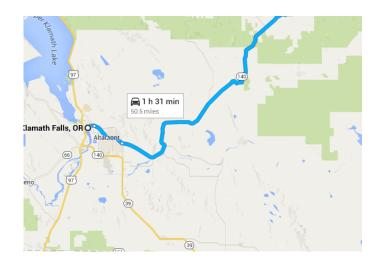
40.6 mi / 54 min



Imagery ©2015 Landsat, Map data ©2015 Google

4/10/2015 11:05 PM 1 of 3

2. Turn left at the 1st cross street onto OR-39



2 of 3 4/10/2015 11:05 PM

#### **BUS N**

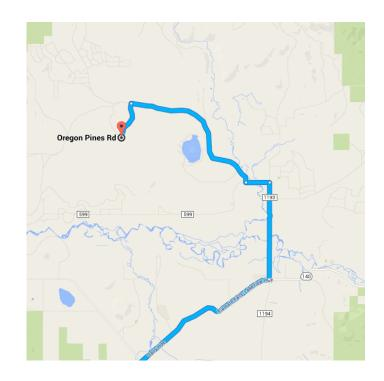
4	3.	Turn left to stay on OR-39 BUS N	_ 299 ft
Ļ	4.	Turn right onto OR-39 BUS N/US-97 B	
Ļ	5.	Keep <b>right</b> to continue on <b>Main St</b>	– 0.6 mi
Ļ	6.	Turn right onto OR-39 S/Crater Lake F	
4	7.	Turn left onto S 6th St	– 2.2 mi
ኻ	8.	Slight left onto OR-140 E	35.2 mi
			JJ.Z 1111

# Follow Godow Spring Rd to Oregon Pines Rd

10.0 mi / 35 min

1.2 mi

Turn left onto Godow Spring Rd 3.0 mi 10. Turn left onto Drews Rd 0.7 mi 11. Turn right onto Oregon Pines Rd 5.0 mi 12. Turn left to stay on Oregon Pines Rd

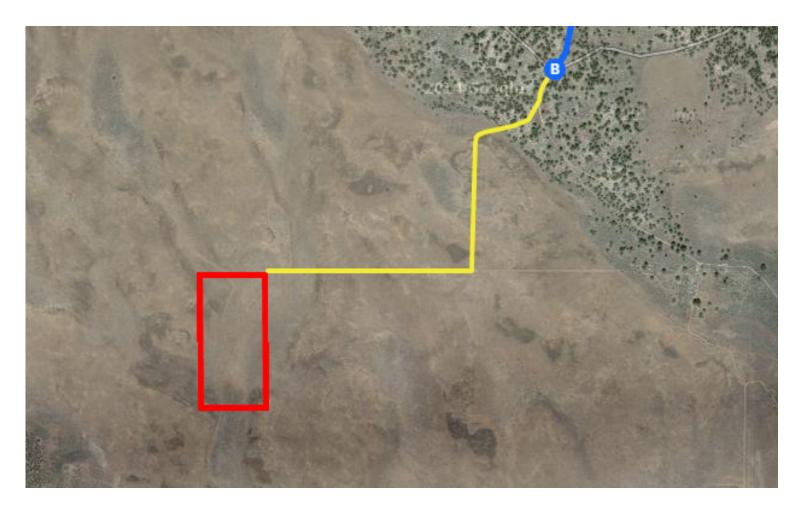


# **Oregon Pines Rd**

Sprague River, OR 97639

These directions are for planning purposes only. You may find that construction projects, traffic, weather, or other events may cause conditions to differ from the map results, and you should plan your route accordingly. You must obey all signs or notices regarding your route.

4/10/2015 11:05 PM



### **Continued Directions**

Unfortunately Google Maps doesn't recognize some of the roads in the area. The yellow line represents continued directions from the Google Maps ending point to the outline of your property a distance of 0.82 of a mile. At the end of the Google earth directions continue left on the dirt road for 346 feet. Turn right onto the dirt road and continue for 0.382 of a mile. turn directly east and continue off road for 0.37 of a mile to the NE corner of the property.