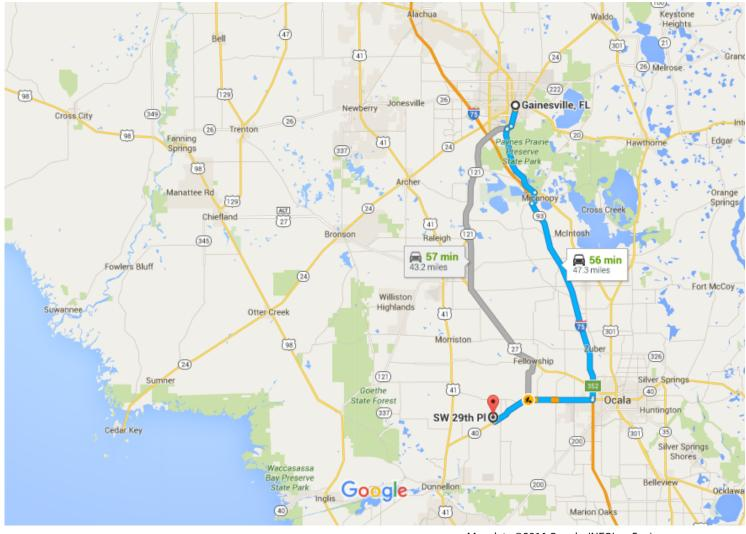
Google Maps Gainesville, FL to SW 29th Pl, Ocala, FL 34481 Drive 47.3 miles, 56 min



Map data ©2016 Google, INEGI 5

GI 5 mi 💶

Gainesville, FL

Take S Main St to US-441 S

— 6 min (3.0 mi)

- Head south on S Main St toward SW 1 Ave/SW 1st Ave
- At the traffic circle, take the 3rd exit and stay on S Main St
- ▶ 3. Turn right onto FL-331 S/SW Williston Rd

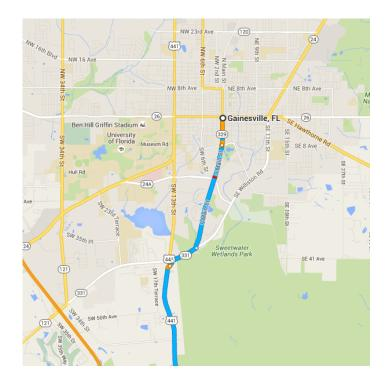
— 0.5 mi

0.5 mi

1.9 mi

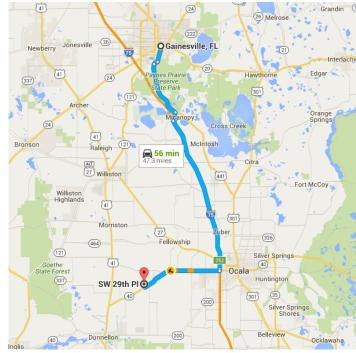
4. Turn left toward US-441 S

– 0.1 mi

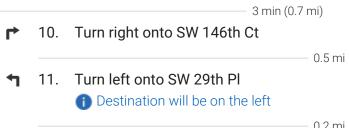


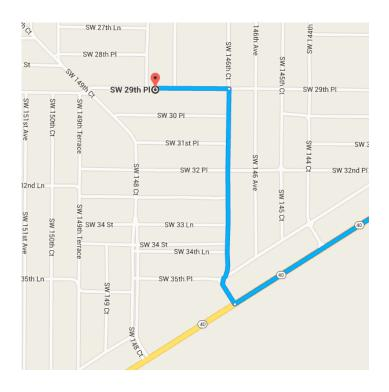
Follow US-441 S, I-75 S and FL-40 W to SW 146th Ct in Marion County

| | | 45 min (43. | 45 min (43.7 mi) | |
|----|----|--|-----------------------|--|
| ٦ | 5. | Slight left onto US-441 S | | |
| L, | 6. | Turn right onto Co Rd 234 | — 8.0 mi | |
| \$ | 7. | Turn left to merge onto I-75 S | — 1.4 mi - 22.6 mi | |
| ٢ | 8. | Take exit 352 for FL-40 toward Ocala/Sliver Springs | - 22.0 [1]] | |
| Ļ | 9. | Turn right onto FL-40 W/W Silver Sprin Blvd Continue to follow FL-40 W | | |
| | | | - 11.5 mi | |



Continue on SW 146th Ct. Drive to SW 29th Pl





SW 29th Pl

Ocala, FL 34481

